

CRIMES AND PRIORITIES

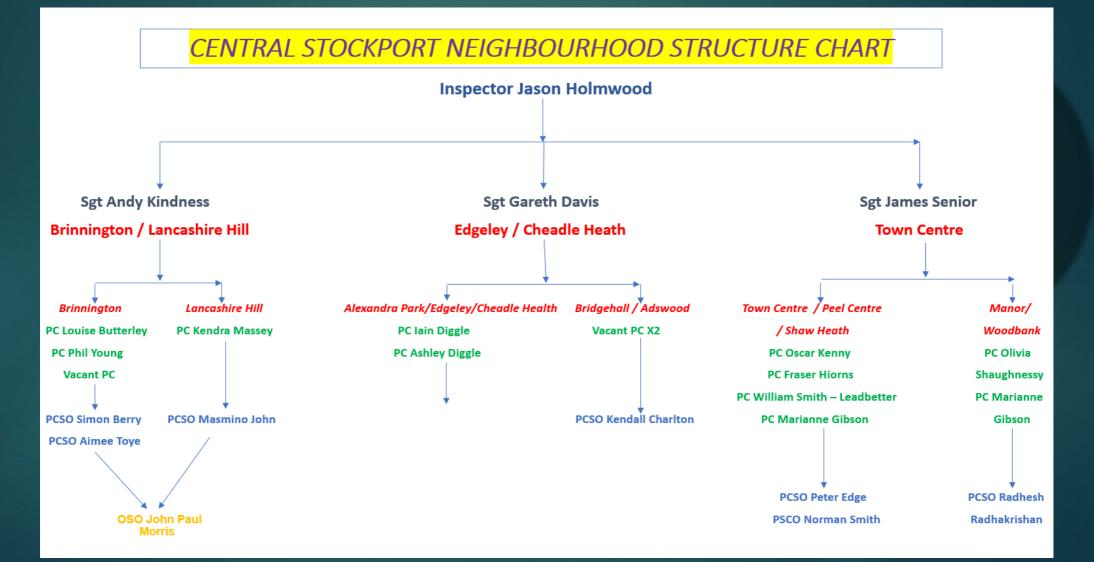
WEEKLY CRIME STATISTICS – WEEK : MARCH 3RD STOCKPORT CENTRAL NEIGHBOURHOOD POLICING TEAM



Neighbourhood Priorities 1. Drugs and Associated ASB 2. Burglaries 3. Speeding and Other Road Traffic Offences

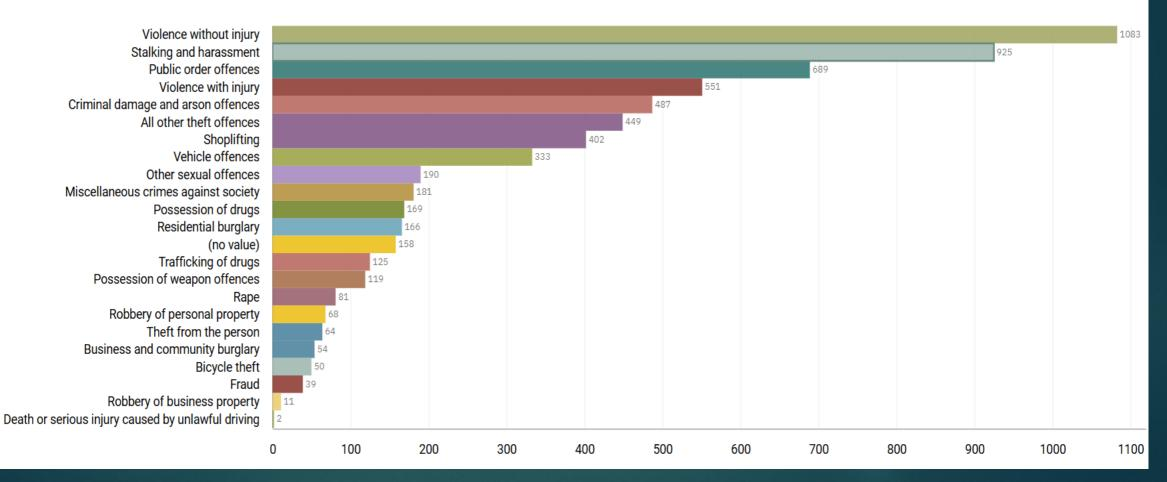


CENTRAL STOCKPORT NEIGHBOURHOOD STRUCTURE CHART





GMP ALL RECORDED CRIME

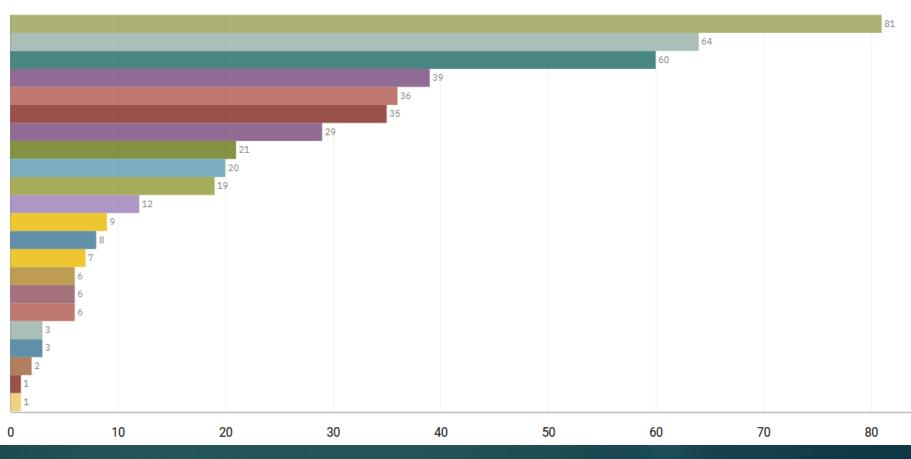




STOCKPORT ALL RECORDED CRIME

Number of Crimes by Crime Tree Level Four (Highest Volume Contributor)

Violence without injury Stalking and harassment Public order offences Shoplifting Criminal damage and arson offences Violence with injury All other theft offences Possession of drugs Residential burglary Vehicle offences Other sexual offences Robbery of personal property Business and community burglary (no value) Miscellaneous crimes against society Rape Trafficking of drugs Bicycle theft Theft from the person Possession of weapon offences Fraud Robbery of business property



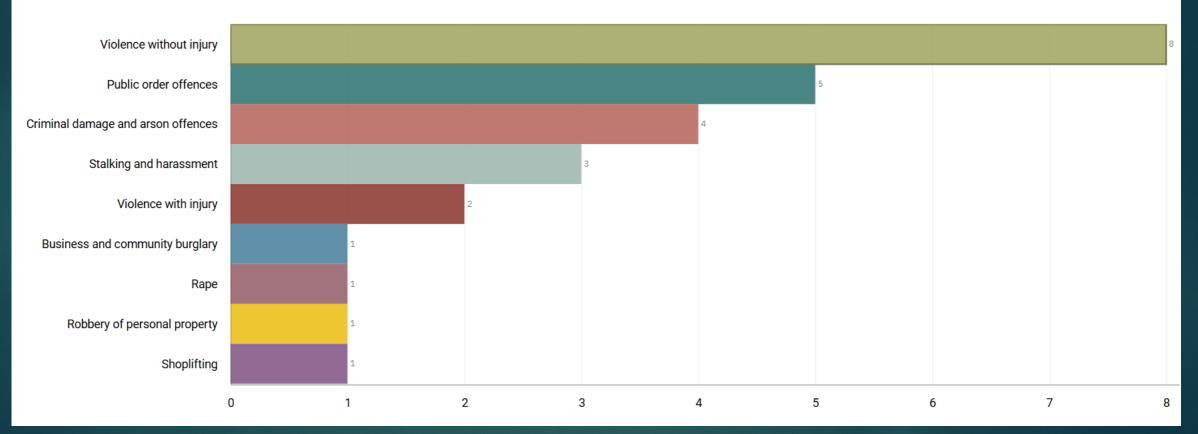


J1F1 Brinnington And J1F2 Lancashire Hill

ALL RECORDED CRIME



J1F1 Brinnington ALL RECORDED CRIME



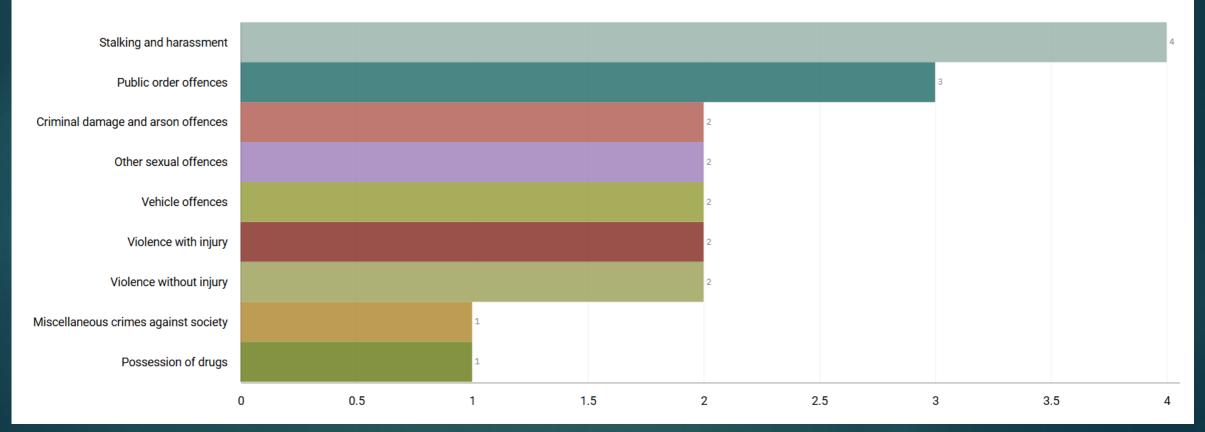
J1F1 Brinnington "Street Name" Stats

| J1F1 | Brinnington | Disturbance | | EXETER ROAD | BRINNINGTON | SK5 8BD |
|------|-------------|-----------------|--|------------------------|-------------|---------|
| | | | | | | |
| J1F1 | Brinnington | Shoplifting | B & M EXPRESS | BRINNINGTON ROAD | BRINNINGTON | SK5 8BT |
| J1F1 | Brinnington | Public Order | | MIDDLESEX ROAD | BRINNINGTON | SK5 8HJ |
| J1F1 | Brinnington | Disturbance | | BLACKBERRY LANE | BRINNINGTON | SK5 8LB |
| 0111 | Diminigion | Disturbance | | DEAORDERIT EANE | BRINNINGTON | ONO OLD |
| J1F1 | Brinnington | Criminal Damage | | RAINHAM WAY | BRINNINGTON | SK5 8HN |
| J1F1 | Brinnington | Public Order | BERWICK PARADE | NORTHUMBERLAND ROAD | BRINNINGTON | SK5 8LQ |
| | | | | | | |
| J1F1 | Brinnington | Public Order | WESTMORLAND PRIMARY SCHOOL | WESTMORLAND DRIVE | BRINNINGTON | SK5 8HH |
| J1F1 | Brinnington | Criminal Damage | | FOLIAGE CRESCENT | BRINNINGTON | SK5 8AP |
| 0111 | Diminigion | Onimital Damage | | | BRINNINGTON | |
| J1F1 | Brinnington | Theft | THE BIG YELLOW SELF STORAGE COMPANY | SPARK BUSINESS PARK | PORTWOOD | SK1 2AD |



F

J1F2 Lancashire Hill ALL RECORDED CRIME



J1F2 Lancashire Hill "Street Name" Stats

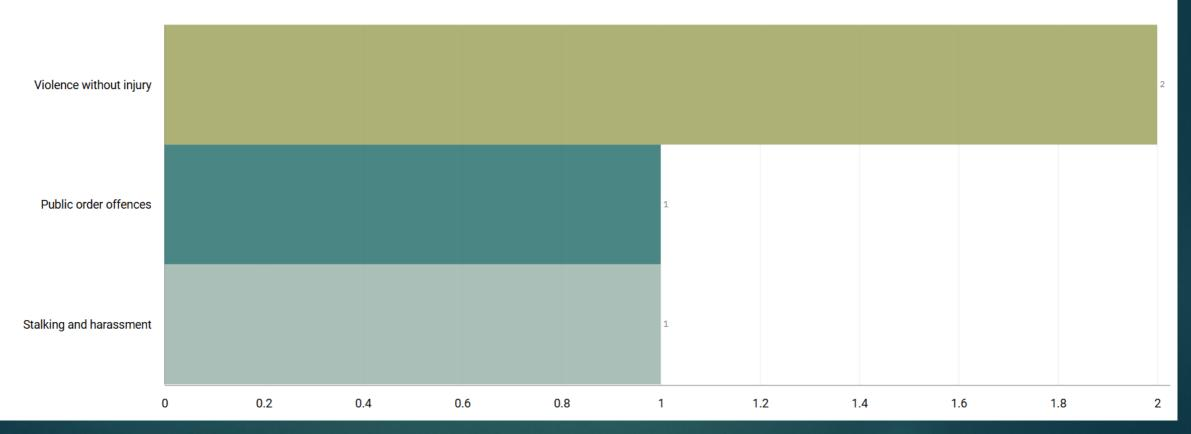
| 1450 | Couth Doddiah | Annoult | | | | |
|------|----------------|-------------------------|-----------------------|-----------------|---------------|----------|
| J1F2 | South Reddish | Assault | PENNY LANE EMBANKMENT | LANCASHIRE HILL | HEATON NORRIS | SK5 7RE |
| J1F2 | South Reddish | Damage To Motor Vehicle | STONEMILL TERRACE | LANCASHIRE HILL | HEATON NORRIS | SK5 7SA |
| 5112 | South Reduisit | Damage to motor venicle | | | HEATON NORRIS | SIG / SA |
| J1F2 | South Reddish | Criminal Damage | THE LONGSONS | LANCASHIRE HILL | HEATON NORRIS | SK5 7RT |
| 5112 | South Reduisit | Chiminal Damage | | | HEATON NORRIG | |
| J1F2 | South Reddish | Public Order | PARK VIEW CENTRE | BAKER STREET | HEATON NORRIS | SK4 1QQ |
| 0112 | Could Readish | | | DARENOTRET | HEATON NORTHO | |
| | | | | | | |
| J1F2 | South Reddish | Neighbour Issues | PENDLEBURY TOWERS | LANCASHIRE HILL | HEATON NORRIS | SK5 7RW |



J1C4 ALEXANDRA PARK J1C5 EDGELEY J1C6 CHEADLE HEATH J1K1 BRIDGEHALL & J1K2 ADSWOOD ALL RECORDED CRIME



J1C4 Alexandra Park ALL RECORDED CRIME

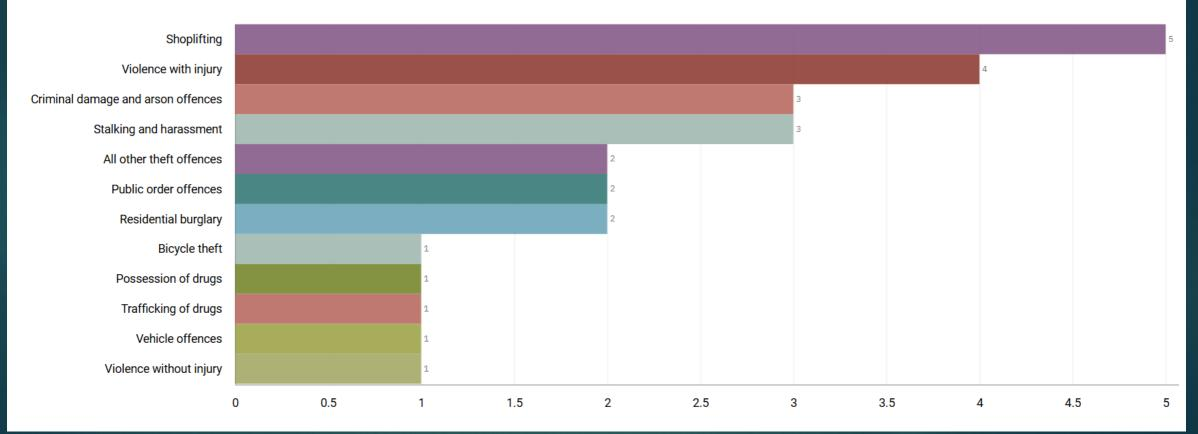


J1C4 Alexandra Park "Street Name" Stats

| J1C4 | Alexandra Park | Assault | TESCO EXPRESS | STOCKPORT ROAD | CHEADLE HEATH | SK3 0PW |
|------|----------------|------------------|----------------|------------------|---------------|----------|
| J1C4 | Alexandra Park | ASB | ALEXANDRA PARK | EDGELEY ROAD | EDGELEY | SK3 9NB |
| 5104 | | ASD | ALEXANDRA PARK | EDGELET ROAD | EDGELET | 343 9110 |
| J1C4 | Alexandra Park | Neighbour Issues | | SHAFTESBURY ROAD | CHEADLE HEATH | SK3 0SH |



J1C5 Edgeley ALL RECORDED CRIME

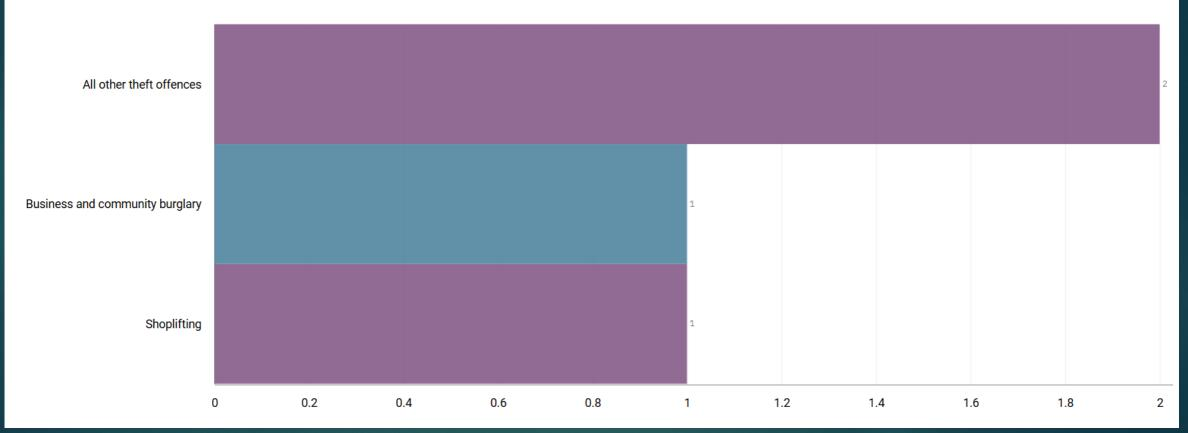


J1C5 Edgeley "Street Name" Stats

| J1C5 | Edgeley | Criminal Damage | | ALDER GROVE | EDGELEY | SK3 0LR |
|------|---------|----------------------|----------------------------|----------------|---------------|---------|
| J1C5 | Edgeley | Theft | | BORDON ROAD | EDGELEY | SK3 0UW |
| J1C5 | Edgeley | Assault | | LABURNUM WAY | EDGELEY | SK3 0LP |
| J1C5 | Edgeley | Shoplifting | WM MORRISON SUPERMARKET | EDGELEY ROAD | CHEADLE HEATH | SK3 0RJ |
| J1C5 | Edgeley | Theft | | BONAR ROAD | EDGELEY | SK3 9PD |
| J1C5 | Edgeley | Attempt Burglary | TRENT COURT | LOMAS STREET | EDGELEY | SK3 9DJ |
| J1C5 | Edgeley | Disturbance | JOLLY CROFTER | CASTLE STREET | EDGELEY | SK3 9AB |
| J1C5 | Edgeley | Assault | STOCKPORT ACADEMY | HEATHBANK ROAD | EDGELEY | SK3 0UP |
| J1C5 | Edgeley | Criminal Damage | | YORK STREET | EDGELEY | SK3 9EQ |
| J1C5 | Edgeley | Theft | WM MORRISON SUPERMARKET | EDGELEY ROAD | CHEADLE HEATH | SK3 0RJ |
| J1C5 | Edgeley | Public Order | SIR ROBERT PEEL | CASTLE STREET | EDGELEY | SK3 9AR |
| J1C5 | Edgeley | Shoplifting | WM MORRISON SUPERMARKET | EDGELEY ROAD | CHEADLE HEATH | SK3 0RJ |
| J1C5 | Edgeley | Theft of Pedal Cycle | STOCKPORT ACADEMY | HEATHBANK ROAD | EDGELEY | SK3 0UP |



J1C6 Cheadle Heath ALL RECORDED CRIME

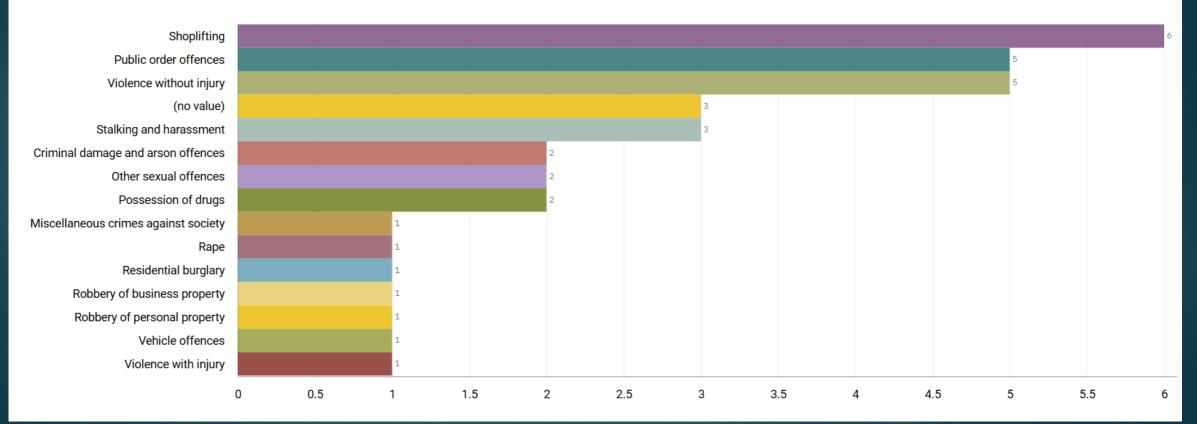


J1C6 Cheadle Heath "Street Name" Stats

| J1C6 | Cheadle Heath | Disturbance | STOCKPORT ROAD | CHEADLE HEATH | SK3 0NW |
|------|----------------|-------------|----------------|---------------|---------|
| 3100 | Cheadle Health | Disturbance | STOCKIOKTIKOAD | | |
| J1C6 | Cheadle Heath | Theft | KENT ROAD | EDGELEY | SK3 0JD |
| | | | | | |
| J1C6 | Cheadle Heath | Burglary | STOCKPORT ROAD | EDGELEY | SK3 0JE |
| J1C6 | Cheadle Heath | Shoplifting | STOCKPORT ROAD | CHEADLE HEATH | SK3 0LX |
| 0100 | Oneadic neath | Onopinting | | | ONO UEX |
| | | | | | |
| J1C6 | Cheadle Heath | Theft | ALGREAVE ROAD | CHEADLE HEATH | SK3 0NH |



J1K1 Adswood/J1K2 Bridgehall ALL RECORDED CRIME



J1K1 Adswood / J1K2 Bridgehall "Street Name" Stats

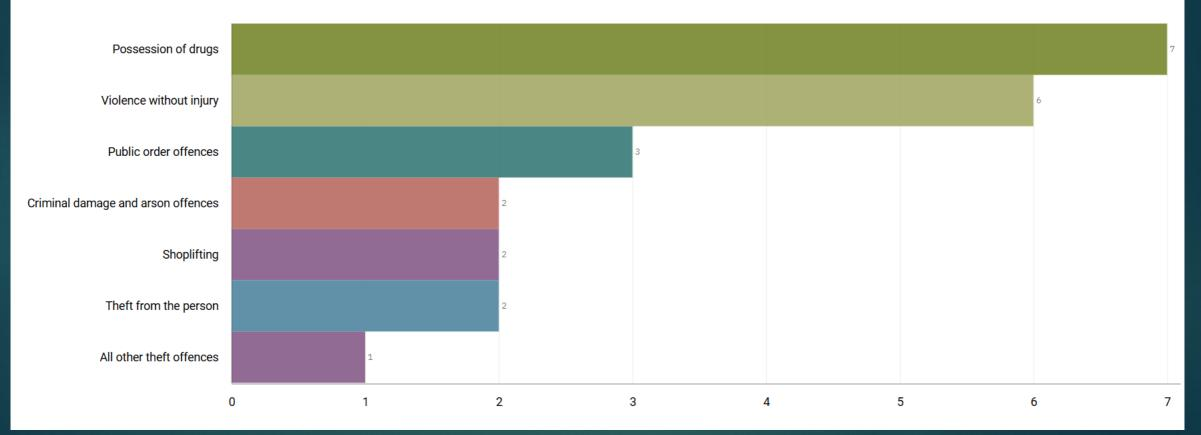
| J1K1 | Adswood/Bridgehall | Burglary | | ASTBURY CRESCENT | ADSWOOD | SK3 8NB |
|------|--------------------|------------------------|----------------|-------------------|---------------|---------|
| J1K2 | Adswood/Bridgehall | Shoplifting | | BRAMHALL LANE | CALE GREEN | SK2 6JA |
| J1K2 | Adswood/Bridgehall | Harassment | | HEATH ROAD | CALE GREEN | SK2 6JJ |
| J1K2 | Adswood/Bridgehall | Shoplifting | | BRAMHALL LANE | CALE GREEN | SK2 6JD |
| J1K2 | Adswood/Bridgehall | Theft | | ELMFIELD ROAD | DAVENPORT | SK3 8SE |
| J1K1 | Adswood/Bridgehall | Disturbance | | WESTMEATH AVENUE | CHEADLE HULME | SK8 5BX |
| J1K2 | Adswood/Bridgehall | Shoplifting | | BRAMHALL LANE | CALE GREEN | SK2 6JD |
| J1K2 | Adswood/Bridgehall | Shoplifting | | BRAMHALL LANE | CALE GREEN | SK2 6JA |
| J1K1 | Adswood/Bridgehall | Disturbance | | ASTBURY CRESCENT | ADSWOOD | SK3 8NB |
| J1K2 | Adswood/Bridgehall | Shoplifting | | BRAMHALL LANE | CALE GREEN | SK2 6JA |
| J1K1 | Adswood/Bridgehall | Theft Of Motor Vehicle | | WRENBURY CRESCENT | ADSWOOD | SK3 8NF |
| J1K2 | Adswood/Bridgehall | Shoplifting | | BRAMHALL LANE | CALE GREEN | SK2 6JD |
| J1K1 | Adswood/Bridgehall | Harassment | CHELFORD HOUSE | SIDDINGTON AVENUE | ADSWOOD | SK3 8LR |
| J1K2 | Adswood/Bridgehall | Shoplifting | | BRAMHALL LANE | CALE GREEN | SK2 6JA |



J1A3 PEEL CENTRE J1B4 WOODBANK, J1B5 WOODBANK



J1A1 Town Centre ALL RECORDED CRIME

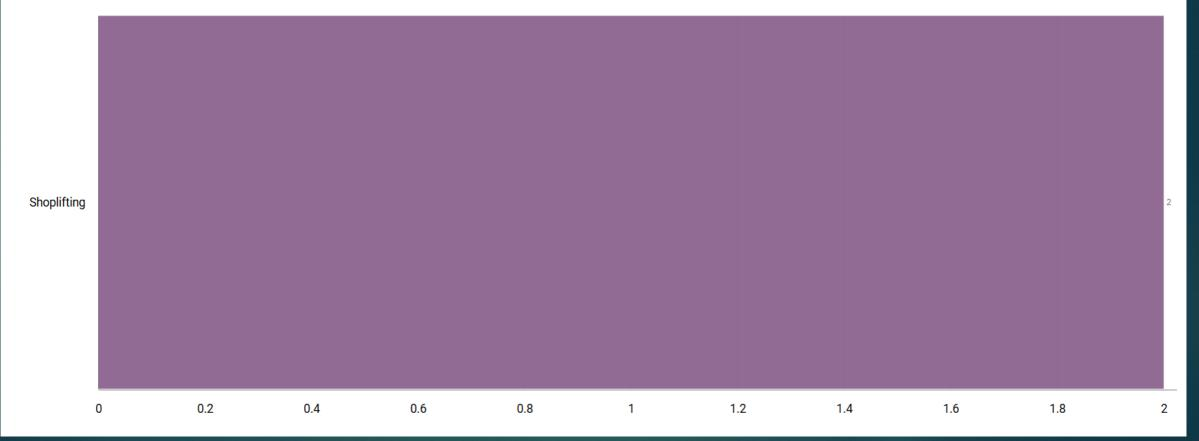


J1A1 Town Centre "Street Name" Stats

| - | | | | | | |
|---|-------|--------------|--------------|---------------------------|--------------------------|---------|
| | J1A1 | Town Centre | Public Order | STOCKPORT INTERCHANGE | SWAINE STREET | SK3 0GJ |
| | | | | | | |
| | J1A1 | Town Centre | Assault | BAKERS VAULTS | BRIDGE STREET BROW | SK1 1EU |
| | | | | | | |
| | J1A1 | Town Centre | Public Order | HERON HOUSE | WELLINGTON STREET | SK1 3BE |
| | | | | | | |
| | J1A1 | Town Centre | Public Order | UNICORN BREWERY | APSLEY STREET | SK1 1FE |
| | J1A1 | Town Centre | ASB | ST PETERS SQUARE | ST PETERSGATE | SK1 1HE |
| | 01771 | iowii ochiic | 10B | | | |
| | J1A1 | Town Centre | ASB | STOCKPORT CENTRAL LIBRARY | WELLINGTON ROAD SOUTH | SK1 3RS |
| | | | | | | |
| | J1A1 | Town Centre | ASB | | MERSEY SQUARE | SK1 1RA |
| | | | | | | |
| | J1A1 | Town Centre | Public Order | | PRINCES STREET | SK1 1RW |
| | | | | | | |
| | J1A1 | Town Centre | Public Order | | ST PETERSGATE | SK1 1EB |
| | | | | | | |
| | J1A1 | Town Centre | Theft | STOCKPORT BUS STATION | MERSEY SQUARE | SK1 1NU |



J1A2 Peel Centre ALL RECORDED CRIME

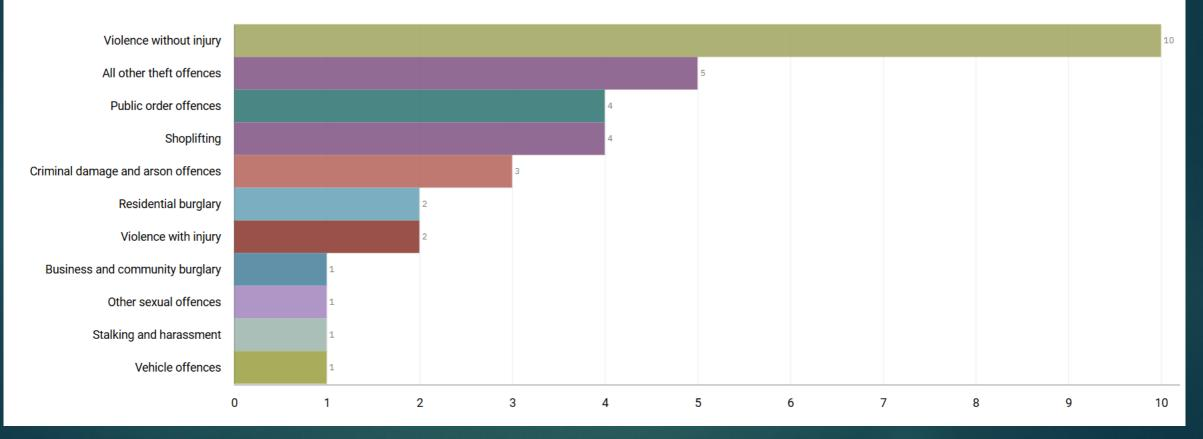


J1A2 Peel Centre "Street Name" Stats

| J1A2 | Peel Centre | Shoplifting | PEEL CENTRE | GREAT PORTWOOD STREET | PORTWOOD | SK1 2HH |
|------|-------------|-------------|-------------|-----------------------|----------|---------|
| | | | | | | |
| J1A2 | Peel Centre | Theft | DUNELM MILL | ST MARYS WAY | PORTWOOD | SK1 2HU |
| | | | | | | |
| J1A2 | Peel Centre | Theft | PEEL CENTRE | GREAT PORTWOOD STREET | PORTWOOD | SK1 2HH |



J1A3 Shaw Heath ALL RECORDED CRIME



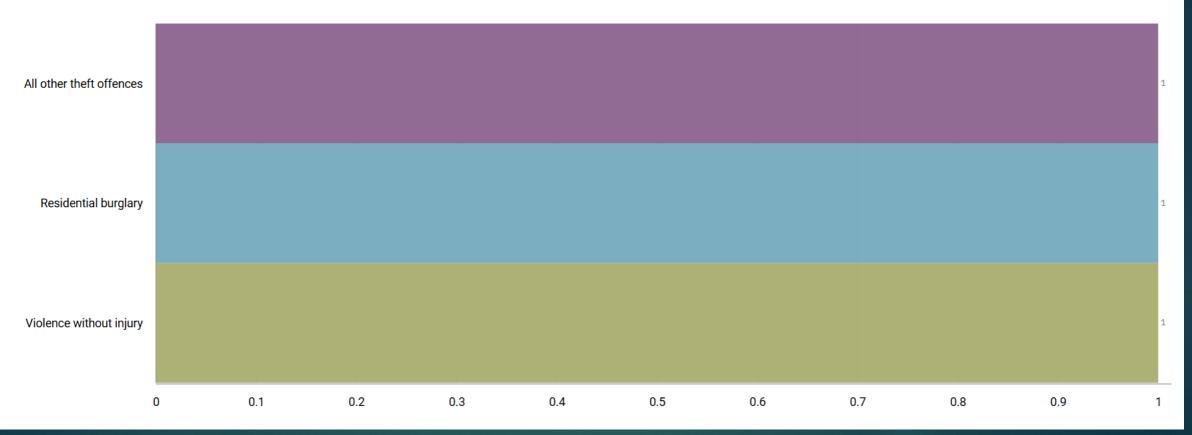
J1A3 Shaw Heath "Street Name" Stats

| J1 | 1A3 | Shaw Heath | Criminal Damage | ONE STOCKPORT EXCHANGE | RAILWAY ROAD | STOCKPORT | SK1 3SW |
|----|-------|-----------------|-----------------|---------------------------|--------------------------|-----------|----------|
| | | | | | WELLINGTON ROAD | | |
| J1 | 1A3 | Shaw Heath | Burglary | | SOUTH | STOCKPORT | SK1 3UA |
| J1 | 1A3 | Shaw Heath | Assault | | VICTORIA CLOSE | STOCKPORT | SK3 8EQ |
| J1 | 1A3 | Shaw Heath | Theft | | CHESWORTH CLOSE | STOCKPORT | SK1 3NT |
| J1 | 1A3 | Shaw Heath | Assault | | MOTTRAM STREET | STOCKPORT | SK1 3PA |
| J1 | 1A3 | Shaw Heath | Assault | | RAILWAY ROAD | STOCKPORT | SK1 3SW |
| | | | | | WELLINGTON ROAD | | |
| J1 | 1A3 | Shaw Heath | Public Order | | SOUTH | STOCKPORT | SK1 3SS |
| J1 | 1A3 | Shaw Heath | Public Order | | MIDDLE HILLGATE | STOCKPORT | SK1 3DG |
| J1 | 1A3 | Shaw Heath | Criminal Damage | SUN AND CASTLE | MIDDLE HILLGATE | STOCKPORT | SK1 3DL |
| J1 | 1A3 | Shaw Heath | Attempted Theft | MOTTRAM TOWERS | MOTTRAM FOLD | STOCKPORT | SK1 3NX |
| | | | | | WELLINGTON ROAD | | |
| J1 | 1A3 | Shaw Heath | Shoplifting | MANSION HOUSE | SOUTH | STOCKPORT | SK1 3UA |
| | | | | | GRAND CENTRAL LEISURE | | |
| J1 | 1A3 | Shaw Heath | Public Order | | PARK | STOCKPORT | SK1 3TA |
| | 4 4 0 | Ob and the effe | | BROOKFIELD HOUSE BUSINESS | WELLINGTON ROAD | | |
| J | 1A3 | Shaw Heath | Disturbance | CENTRE | | STOCKPORT | SK2 6NG |
| 14 | 1A3 | Shaw Heath | Burglary | | WELLINGTON ROAD SOUTH | STOCKPORT | SK1 3UA |
| | 1A3 | Shaw Heath | Public Order | | RAILWAY ROAD | STOCKPORT | SK1 35W |
| J | IAJ | Shaw heath | Fublic Order | | WELLINGTON ROAD | STUCKFUNT | SKT 3377 |
| J1 | 1A3 | Shaw Heath | Public Order | | SOUTH | STOCKPORT | SK1 3SS |
| • | | | | | WELLINGTON ROAD | | |
| J1 | 1A3 | Shaw Heath | Shoplifting | NEW MANSION HOUSE | SOUTH | STOCKPORT | SK1 3UR |
| J1 | 1A3 | Shaw Heath | Theft | STOCKPORT SPORTS TRUST | GRAND CENTRAL SQUARE | STOCKPORT | SK1 3TA |
| J1 | 1A3 | Shaw Heath | Assault | | EXCHANGES STREET | STOCKPORT | SK1 3NF |
| | | | | | GRAND CENTRAL LEISURE | | |
| J1 | 1A3 | Shaw Heath | Public Order | | PARK | STOCKPORT | SK3 9DR |



᠂

J1B4 Woodbank ALL RECORDED CRIME

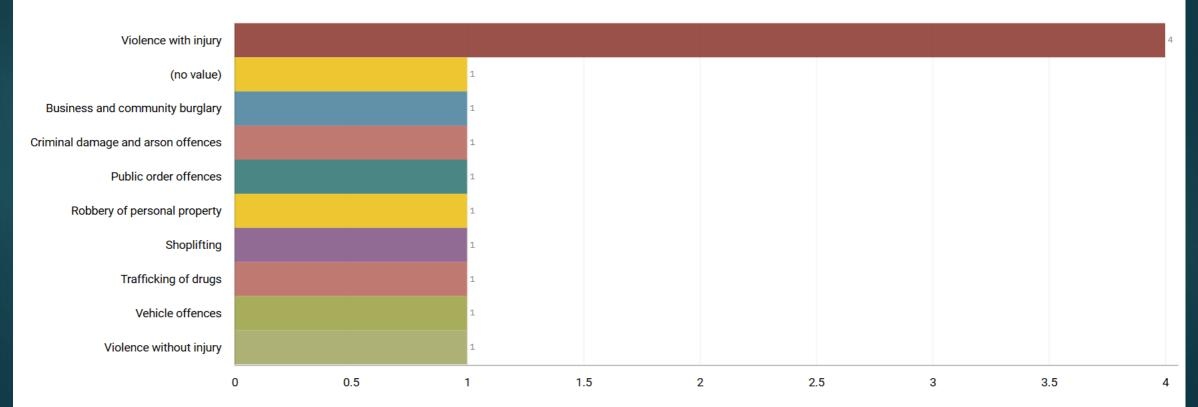


J1B4 Woodbank "Street Name" Stats

| J1B4 | Woodbank | Burglary | GREYSTOKE STREET | OFFERTON | SK1 4DQ |
|------|-----------|----------|------------------|----------|---------|
| 5164 | WOODDAIIK | burglary | GREISTORE STREET | OFFERION | SKT 4DQ |
| | | | | | |
| | | | | | |
| | | | | | |



J1B5 Hillgate and Heavily ALL RECORDED CRIME



J1B5 Hillgate And Heavily "Street Name" Stats

| J1B5 | Hillgate/Heaviley | Burglary | BRITISH TELECOM PLC | BRUNDRETT STREET | OFFERTON | SK1 4LW |
|------|-------------------|------------------------|---------------------|------------------|-----------|-----------|
| | | | | | | |
| J1B5 | Hillgate/Heaviley | Theft Of Motor Vehicle | | CARNARVON STREET | OFFERTON | SK1 4DY |
| | | | | | | |
| J1B5 | Hillgate/Heaviley | Neighbour Issues | | WINSTER GROVE | HEAVILEY | SK2 6DY |
| J1B5 | Hillgate/Heaviley | Youth | | WINSTER GROVE | HEAVILEY | SK2 6DY |
| 0120 | ringatorriournoy | | | | | 0112 00 1 |
| J1B5 | Hillgate/Heaviley | Shoplifting | LIDL | HEMPSHAW LANE | STOCKPORT | SK14 4LG |
| J1B5 | Hillgate/Heaviley | ASB | VOEWOOD HOUSE | VICTORIA PARK | OFFERTON | SK1 4ES |
| J1B5 | Hillgate/Heaviley | ASB | | WINSTER GROVE | HEAVILEY | SK2 6DY |
| | 0 7 | | | | | |
| J1B5 | Hillgate/Heaviley | ASB | | WINSTER GROVE | HEAVILEY | SK2 6DY |
| | | | | | | |
| J1B5 | Hillgate/Heaviley | Attempted Robbery | LIDL | HEMPSHAW LANE | STOCKPORT | SK14 4LG |
| | | 405 | | | | |
| J1B5 | Hillgate/Heaviley | ASB | | WINSTER GROVE | HEAVILEY | SK2 6DY |